



SUITE 27
77 MARK DRIVE
SAN RAFAEL, CA 94903

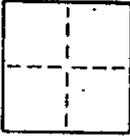
CORNER RECORD

2/4

COUNTY OF Marin T. _____ R. _____ MERIDIAN CALIFORNIA

CORNER TYPE: GOVT. CORNER MEANDER RANCHO CONTROL OTHER

CORNER IDENTIFICATION — DATE OF VISIT _____ 19__



CORNER — LEFT AS FOUND FOUND AND TAGGED REESTABLISHED OBLITERATED CORNER REBUILT

PHYSICAL DESCRIPTION OF CORNER FOUND; EVIDENCE AND METHOD USED TO IDENTIFY OR REESTABLISH



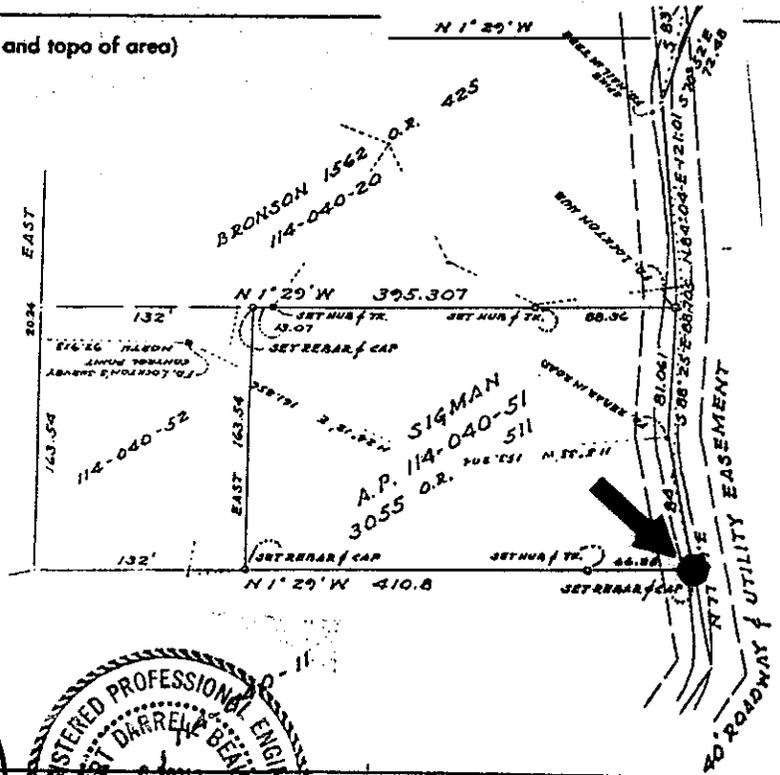
Portion of the "Dream Farm" as surveyed by the original surveyor for its division in 1954. (Orig. Surveyors: Egolf and Lockton)
Re-tracement of control points set to reference this survey.

PHYSICAL DESCRIPTION OF MONUMENTS, RESULT OR PERPETUATED

● Set rebar and cap L.S. 3887

CALIFORNIA COORDINATE SYSTEM ORDER: FIRST SECOND THIRD
STATIONS USED: NGS (USC & GS) STATE COUNTY OTHER STATION _____ STATION _____
ZONE _____ ELEVATION _____ NORTHINGS (Y) _____ EASTINGS (X) _____

SKETCH: (Include reference tie or witness points, remarks and topo of area)



SURVEYOR'S CERTIFICATE
THIS CORNER RECORD WAS PREPARED BY ME OR UNDER MY DIRECTION IN CONFORMANCE WITH THE SURVEYORS ACT ON Sept. 28 1988

SIGNED: _____
L.S. or R.C.E. No. _____

COUNTY SURVEYOR'S CERTIFICATE
THE CORNER RECORD WAS RECEIVED 10/2 1988
AND EXAMINED AND FILED 10/4 1988
BY: RDB
TITLE: DSM

DOCUMENT No. _____

STATEMENT ON BACK OF SHEET

YES NO

SEAL

6/20/92

