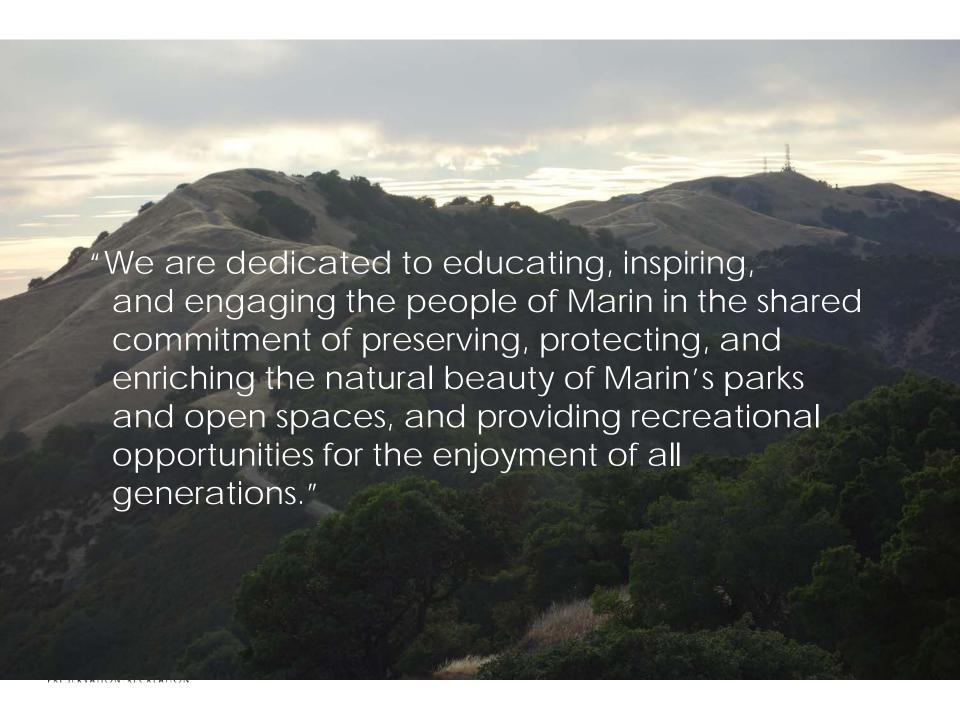


## REGION 2 DESIGNATION

THE ROAD AND TRAIL MANAGEMENT PLAN







### PURPOSE OF MEETING

- Review RTMP basics
- Describe RTMP designation process
- Orientation to RTMP project proposal process
- Breakout into groups
  - Review proposed road and trail designations for Region 2
  - Solicit and collect public input



### PURPOSE OF MEETING

BONUS: Brief presentation by MMWD

 Proposed trail project near Cascade Canyon

 Opportunity to engage with MMWD staff to ask questions and provide feedback during breakout



### RTMP REGION 2 DESIGNATION

# Part I: The Road and Trail Management Plan



### LONG TERM GOALS OF RTMP

 Designate a sustainable road and trail system that requires less maintenance

- Achieve measurable reductions in physical and environmental impacts associated with the road and trail system
- Enhance visitor experience and safety for hikers, equestrians, and bicycles.



### COMPONENTS OF RTMP

- 2011 Existing Conditions Report
- Policies (existing, amended, new: all gathered together in one place)
- Process for establishing a designated system
- Process for sourcing project proposals to amend the system
- Standards, guidelines, and best management practices (BMPs)





### RTMP IMPLEMENTATION

- System designation
  - Provides "starting point" for RTMP implementation

- Project sourcing, selection, & approval
  - Future projects will make incremental adjustments to the designated system
- Baseline monitoring
  - "Pay as we go" system resulting in continuous physical and environmental improvement

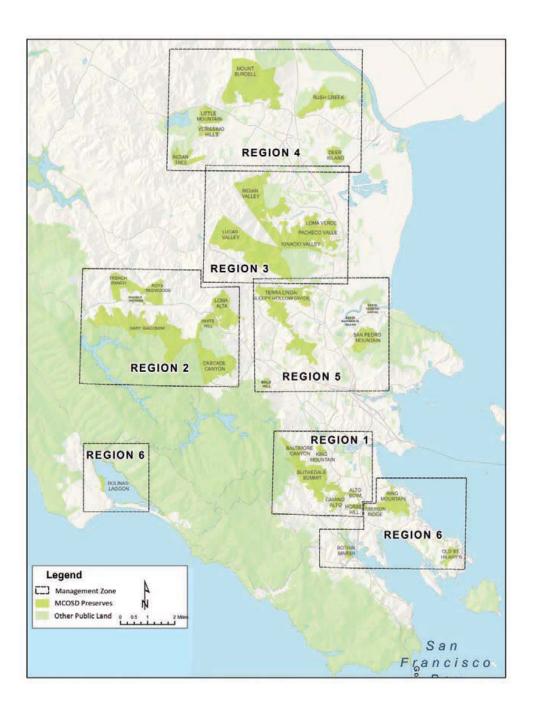


# Part II: Introduction to System Designation

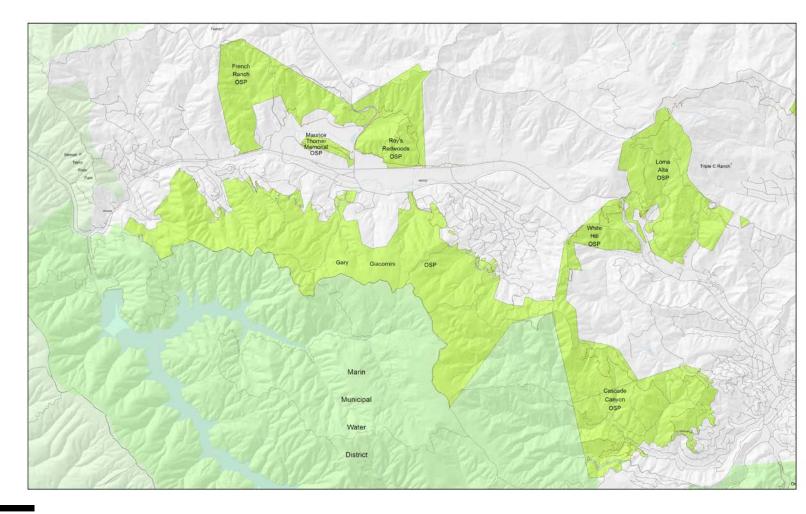


### SYSTEM DESIGNATION





### SYSTEM DESIGNATION

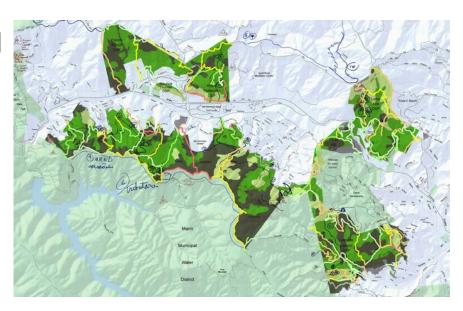




### SYSTEM DESIGNATION COMPONENTS

12.

 Staff proposal based on policy input contained in final RTMP, the ECR, and public input received during previous RTMP workshops



- Based on <u>EXISTING</u> Baseline Network (as of Fall 2011)
- If it's not designated, it won't be maintained and might eventually be actively decommissioned
- Only designated roads and trails will be shown on our public maps



### WHAT SYSTEM DESIGNATION IS NOT

Decision of where to locate new trails

## 13.

 Change-in-use for <u>currently</u> signed and maintained facilities

 Specific decisions about how to improve or amend existing facilities



- Is it in the 2011 Existing Conditions Report?
  - Only facilities surveyed in 2011 report are managed within the RTMP
  - 250 miles across 6 regions
- For those facilities mapped in the ECR: Are they in (Designated), or out (Undesignated)?



For those facilities that are <u>IN</u> (i.e. Designated):

- Already signed & maintained: No change in use for now
  - Use may or may not change later in conjunction with budgeted RTMP project



For those facilities that are <u>IN</u> (i.e. Designated):

- Not currently signed & maintained:
  - Proposed new designated use on maps today.
  - Not open until brought up to standard of their intended use
  - Required work must comply with RTMP process & BMPs (e.g. CEQA review, net baseline reductions)
  - Progress on the design and planning for these projects will be posted to RTMP page
  - High priority



 For those facilities surveyed in 2011 and that are <u>OUT</u> (i.e. Undesignated):

- Will no longer maintain
- Might be actively decommissioned over time
  - Often in conjunction with other work to improve existing facilities or build new trail
  - Subject to formal outreach/planning processes
- Some will be subject to passive decommission ("benign neglect")



- IMPORTANT: Trails not in 2011 ECR and/or illegally improved since 2011:
  - Managed outside of the RTMP process
  - Subject to decommission
  - <u>Unimproved</u> game trails (footpaths) not a target for decommission unless they present a threat to natural resources



## PROPOSED DESIGNATION BREAKOUT

### **DRAFT MAP REDACTED**



## PROPOSED DESIGNATION BREAKOUT

### **DRAFT MAP REDACTED**



## PROPOSED DESIGNATION BREAKOUT

### **DRAFT MAP REDACTED**



- Things to focus on in the breakout
  - Feedback regarding the proposed system designation (trails "in" vs trails that are "out")

- Proposed use designations for previously unsigned & unmaintained trails
- Tips
  - Be as specific as possible
  - Don't table hop
  - Positive feedback is just as important as negative



# Part III: Beyond Designation Project Proposals and Selection



Baseline for Region One is: 6,300

 In any given year, net projected impact of projects in that region must reduce the region's overall baseline score.

- Public can submit proposals to alter and/or amend designated system
  - Form available on our website



- Road and trail projects are composed of actions:
  - Planned Maintenance
  - Reconstruction
  - Reroute
  - Decommission of non-system (i.e. undesignated) trails
  - New Trail Construction
  - Road-to-Trail Conversion
  - Change-in-use (in conjunction with other actions)
- Actions in proposal must create overall reduction in net biophysical impacts for those trails





- Basic structure of a public proposal
  - Project Overview
  - List of Actions
  - Action-by-action implementation details



- Minimum requirements for proposals
  - Complete with enough supporting information to allow staff to fully evaluate and score it
- **27**.
- Consistent with the policies, standards, guidelines and BMP's contained in the RTMP
- When scored by staff, shows net projected reductions to existing baselines



Examples of proposals that can't be processed

28.

 Projects that consist ONLY of a proposed change-in-use (there must be a physical component)

Do nothing proposals "don't touch x trail"

 Proposals that do not identify any actions that would reduce biophysical scores of existing facilities



- Ingredients of a good (i.e. successful) proposal
  - Thoughtful and honest about anticipated pros and cons
- 29.
- The greater the net environmental benefit (i.e. projected baseline reduction) the higher the ranking
- Result of <u>broad</u> engagement with greater community
- Will identify resources to implement (importance of leveraging Measure A and District funds)



- When and how public proposals will be accepted
  - Anytime following Region 2 designation
  - Following initial outreach, will formally solicit proposals annually in April
  - Submit by August 31 to have a chance of being considered for the following year's budget
  - Editable PDF form available on our website
  - Alternative arrangements available for persons with disabilities





- How will I know what happened to my proposal?
  - Proposals inconsistent with the RTMP will not be scored
- 31.
- Scored proposals will be added to the running list of proposed projects
- List will be periodically updated and made available online



- For high-priority projects identified as prospects for near-term budgeting and implementation
  - Direct engagement with staff and other constituencies
- 32.
- Field visits
- Progress reports on RTMP web page
- Once budgeted
  - Detailed design work
  - Environmental review (CEQA)
  - Proposal just a starting place final designs
    subject to change through process



### **NEXT STEPS**

- What happens next
  - We take the input we gather today and re-huddle
  - Final system map posted to web site in approximately 4-6 weeks
- 33.
- Project proposals accepted following system designation
- Watch the website for:
  - Progress reports on Marin County Parks' work to improve and open newly designated trails
  - Updates to the list of public proposed projects







Thank you for coming!
Follow our progress at
<a href="https://www.marincountyparks.org">www.marincountyparks.org</a>
<a href="mailto:csomers@marincounty.org">csomers@marincounty.org</a>
Carl Somers (415) 473-2820

