

MAP 2-19a MARIN COUNTYWIDE TRAILS PLAN: Status of the 1994 CWP to the Draft CWP Update

Legend

County Boundary

Water Bodies

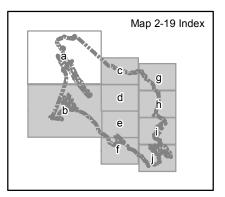
Trails

Existing 1994 CWP Trails

Proposed 1994 CWP Trails

Trails Constructed Since 1994

Trails Proposed in the Draft CWP Update



IMPORTANT NOTICE

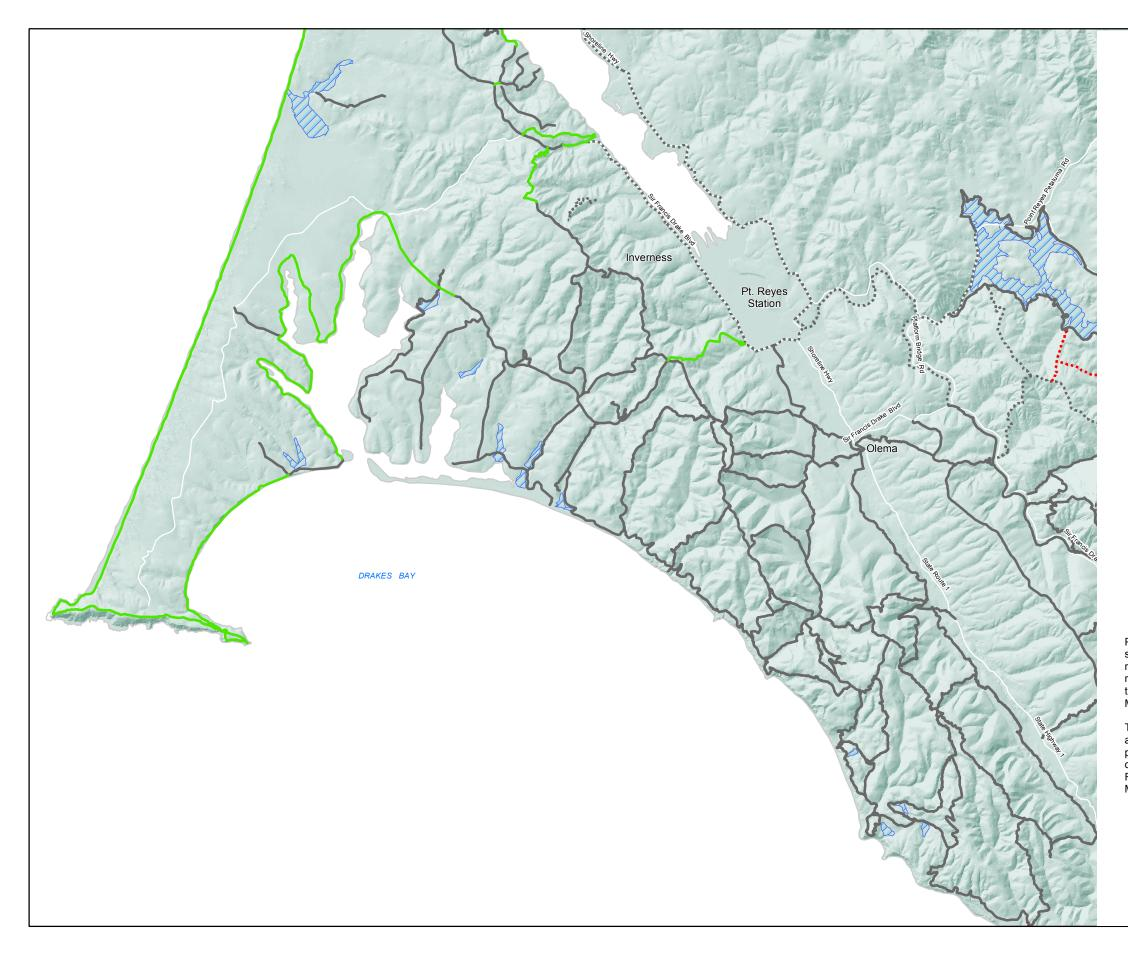
Proposed trail routes indicated shall not be considered specific trail alignments; such alignments shall be obtained and developed pursuant to the trail implementation recommendations set forth in the Marin Countywide Plan. Trail easements may only be requested along routes as are generally shown on this map. For further information on trail alignment and general plan policies, please contact the Marin County Community Development Agency at (415) 499-6269.

This map is not a trail guide. This map is a planning tool. Many of the routes or staging areas identified on the map are simply proposed and not open to the public for any purpose. This map does not convey any rights to the public to use any trail routes shown on this drawing; nor does this map exempt any person from trespassing charges. For copies of maps about existing trails that are available for public use, contact the Marin County Department of Parks and Open Space at (415) 499-6387.

Fee 0 4,000 8,000 16,000

THIS MAP WAS DEVELOPED FOR GENERAL PLAN PURPOSES. THE COUNTY OF MARIN IS NOT RESPONSIBLE OR LIABLE FOR USE OF THIS MAP BEYOND ITS INTENDED PURPOSE.

Date: August 27, 2007 File: Trail 2-19a.mxd



MAP 2-19b MARIN COUNTYWIDE TRAILS PLAN: Status of the 1994 CWP to the Draft CWP Update

Legend

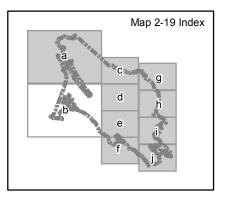
County Boundary
Water Bodies

Trails

Existing 1994 CWP Trails
Proposed 1994 CWP Trails

Trails Constructed Since 1994

Trails Proposed in the Draft CWP Update



IMPORTANT NOTICE

Proposed trail routes indicated shall not be considered specific trail alignments; such alignments shall be obtained and developed pursuant to the trail implementation recommendations set forth in the Marin Countywide Plan. Trail easements may only be requested along routes as are generally shown on this map. For further information on trail alignment and general plan policies, please contact the Marin County Community Development Agency at (415) 499-6269.

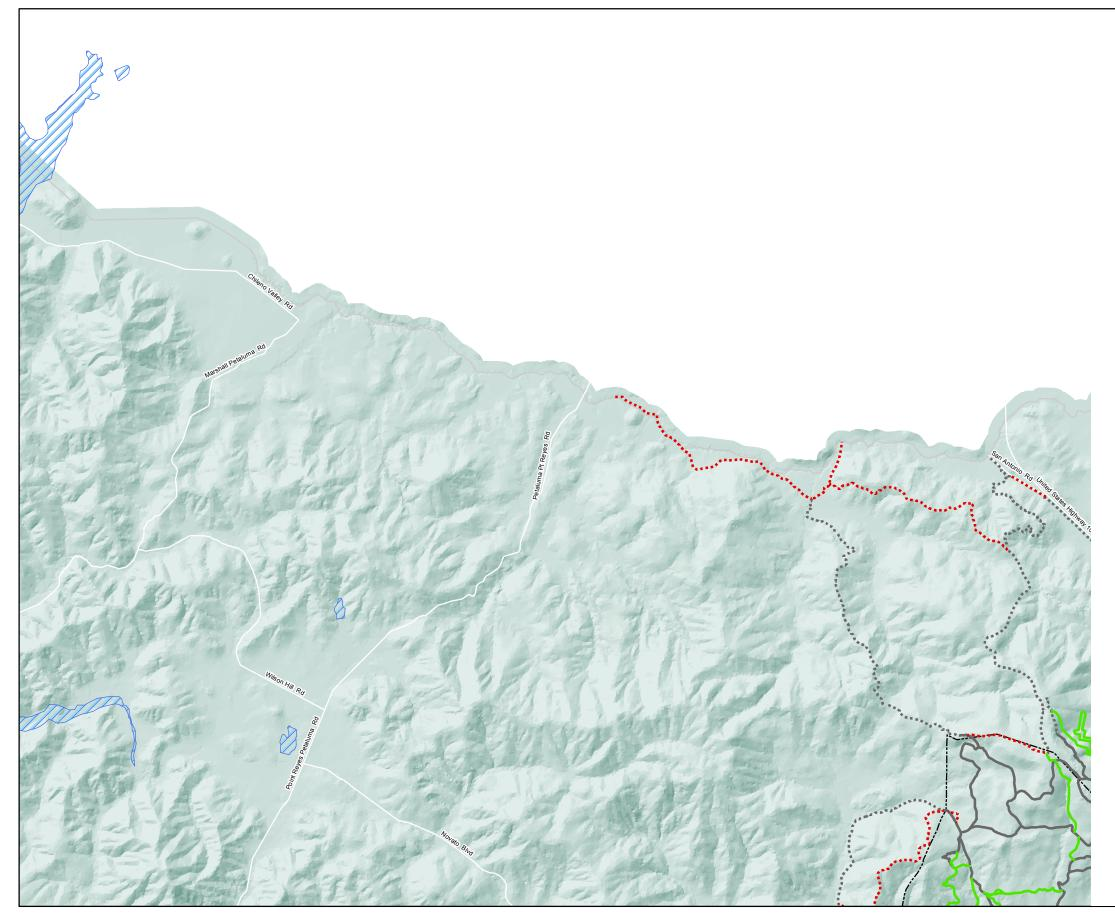
This map is not a trail guide. This map is a planning tool. Many of the routes or staging areas identified on the map are simply proposed and not open to the public for any purpose. This map does not convey any rights to the public to use any trail routes shown on this drawing; nor does this map exempt any person from trespassing charges. For copies of maps about existing trails that are available for public use, contact the Marin County Department of Parks and Open Space at (415) 499-6387.

0 4,000 8,000 16,000

THIS MAP WAS DEVELOPED FOR GENERAL PLAN PURPOSES. THE COUNTY OF MARIN IS NOT RESPONSIBLE OR LIABLE FOR USE OF THIS MAP BEYOND ITS INTENDED PURPOSE.

Date: August27, 2007

File: Trail 2-19b.mxd



MAP 2-19c MARIN COUNTYWIDE TRAILS PLAN: Status of the 1994 CWP to the Draft CWP Update

Legend

County Boundary

City Boundary

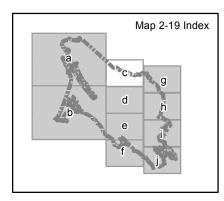
Water Bodies

Trails

Existing 1994 CWP Trails

Proposed 1994 CWP Trails
Trails Constructed Since 1994

Trails Proposed in the Draft CWP Update



IMPORTANT NOTICE

Proposed trail routes indicated shall not be considered specific trail alignments; such alignments shall be obtained and developed pursuant to the trail implementation recommendations set forth in the Marin Countywide Plan. Trail easements may only be requested along routes as are generally shown on this map. For further information on trail alignment and general plan policies, please contact the Marin County Community Development Agency at (415) 499-6269.

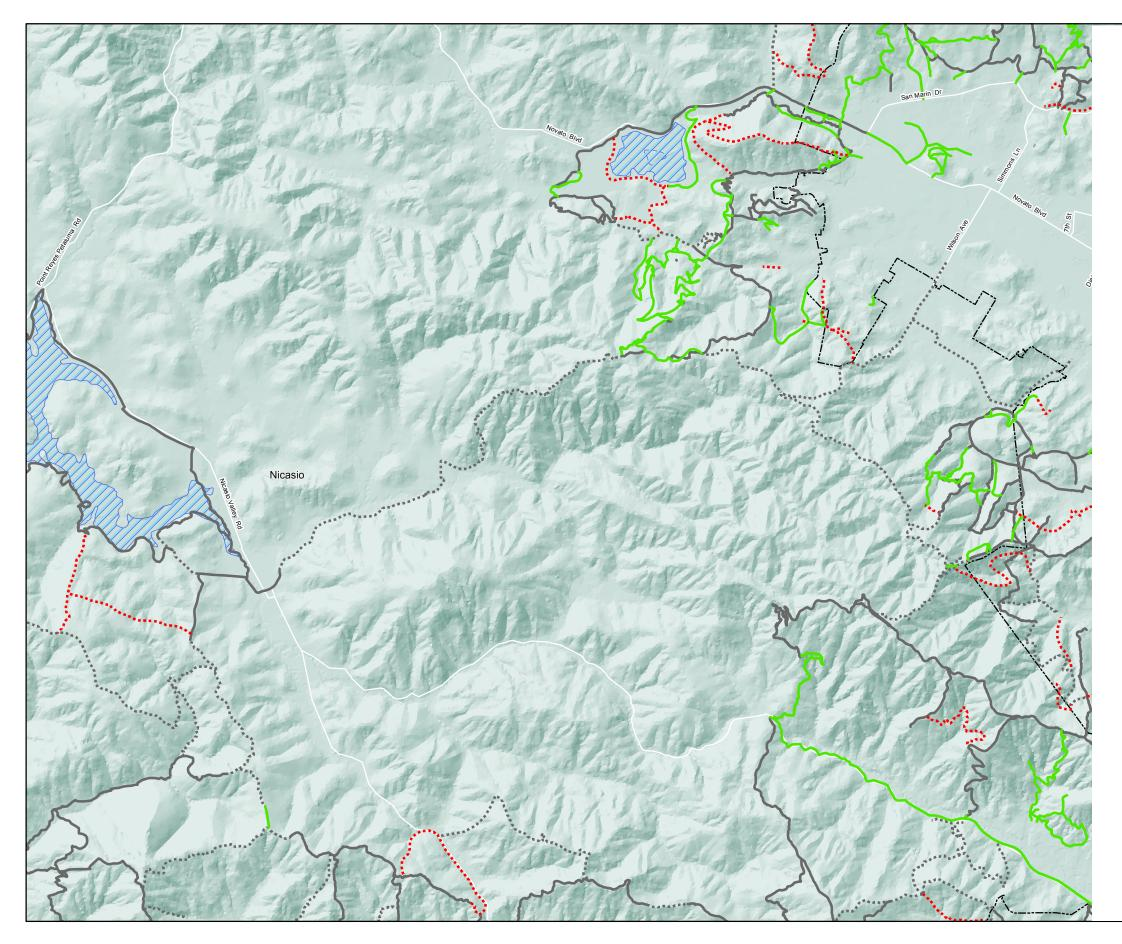
This map is not a trail guide. This map is a planning tool. Many of the routes or staging areas identified on the map are simply proposed and not open to the public for any purpose. This map does not convey any rights to the public to use any trail routes shown on this drawing; nor does this map exempt any person from trespassing charges. For copies of maps about existing trails that are available for public use, contact the Marin County Department of Parks and Open Space at (415) 499-6387.

Fe 0 2,000 4,000 8,000

THIS MAP WAS DEVELOPED FOR GENERAL PLAN PURPOSES.
THE COUNTY OF MARIN IS NOT RESPONSIBLE OR LIABLE FOR
USE OF THIS MAP BEYOND ITS INTENDED PURPOSE.

Date: August 27, 2007

File: Trail 2-19c.mxd



MAP 2-19d MARIN COUNTYWIDE TRAILS PLAN: Status of the 1994 CWP to the Draft CWP Update

Legend

County Boundary

_____ _____ City Boundary

Water Bodies

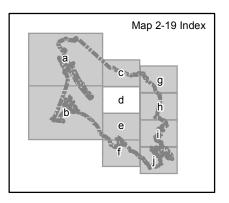
Trails

Existing 1994 CWP Trails

Proposed 1994 CWP Trails

Trails Constructed Since 1994

Trails Proposed in the Draft CWP Update



IMPORTANT NOTICE

Proposed trail routes indicated shall not be considered specific trail alignments; such alignments shall be obtained and developed pursuant to the trail implementation recommendations set forth in the Marin Countywide Plan. Trail easements may only be requested along routes as are generally shown on this map. For further information on trail alignment and general plan policies, please contact the Marin County Community Development Agency at (415) 499-6269.

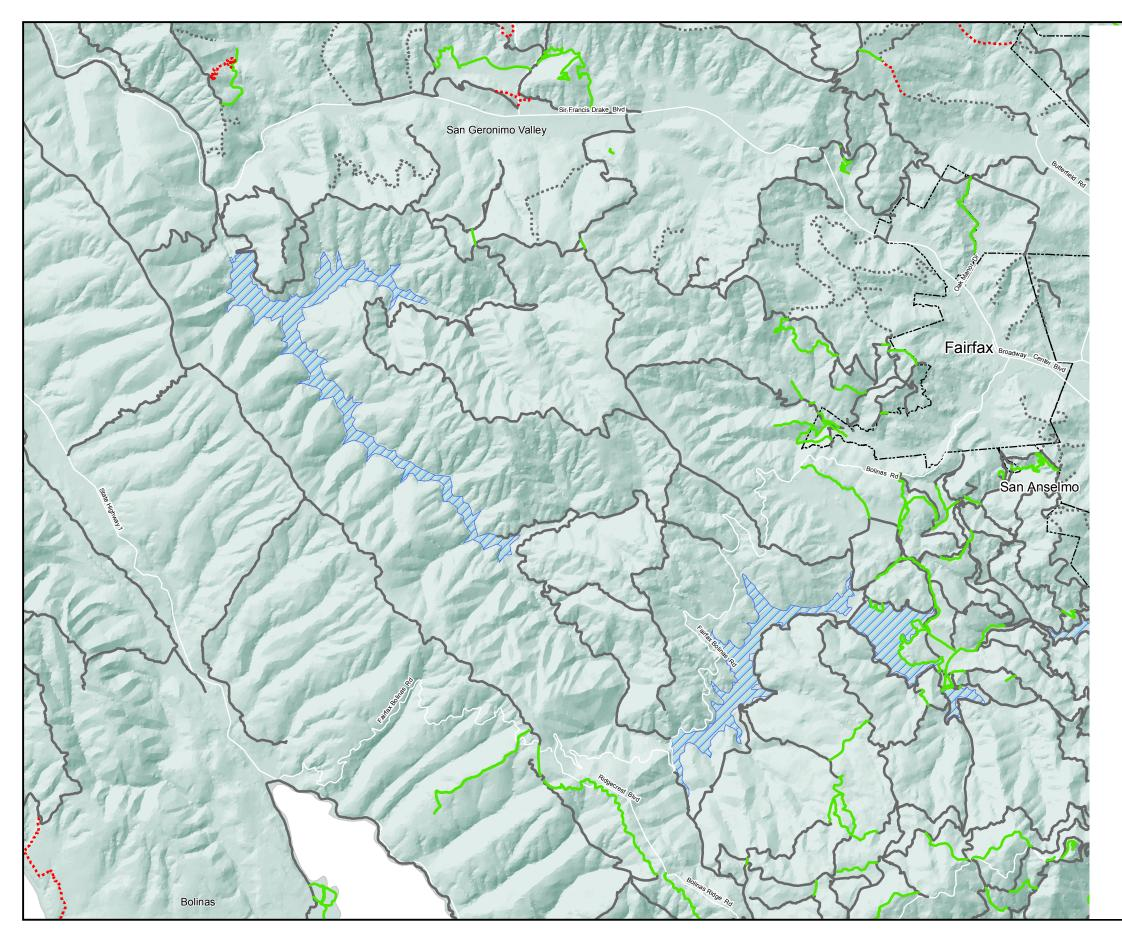
This map is not a trail guide. This map is a planning tool. Many of the routes or staging areas identified on the map are simply proposed and not open to the public for any purpose. This map does not convey any rights to the public to use any trail routes shown on this drawing; nor does this map exempt any person from trespassing charges. For copies of maps about existing trails that are available for public use, contact the Marin County Department of Parks and Open Space at (415) 499-6387.

0 2,000 4,000 8,000

THIS MAP WAS DEVELOPED FOR GENERAL PLAN PURPOSES. THE COUNTY OF MARIN IS NOT RESPONSIBLE OR LIABLE FOR USE OF THIS MAP BEYOND ITS INTENDED PURPOSE.

Date: August 27, 2007

File: Trail 2-19d.mxd



MAP 2-19e MARIN COUNTYWIDE TRAILS PLAN: Status of the 1994 CWP to the Draft CWP Update

Legend

County Boundary

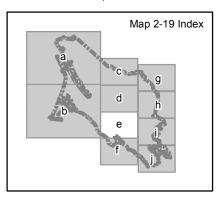
City Boundary
Water Bodies

Trails

Existing 1994 CWP Trails

Proposed 1994 CWP Trails
Trails Constructed Since 1994

Trails Proposed in the Draft CWP Update



IMPORTANT NOTICE

Proposed trail routes indicated shall not be considered specific trail alignments; such alignments shall be obtained and developed pursuant to the trail implementation recommendations set forth in the Marin Countywide Plan. Trail easements may only be requested along routes as are generally shown on this map. For further information on trail alignment and general plan policies, please contact the Marin County Community Development Agency at (415) 499-6269.

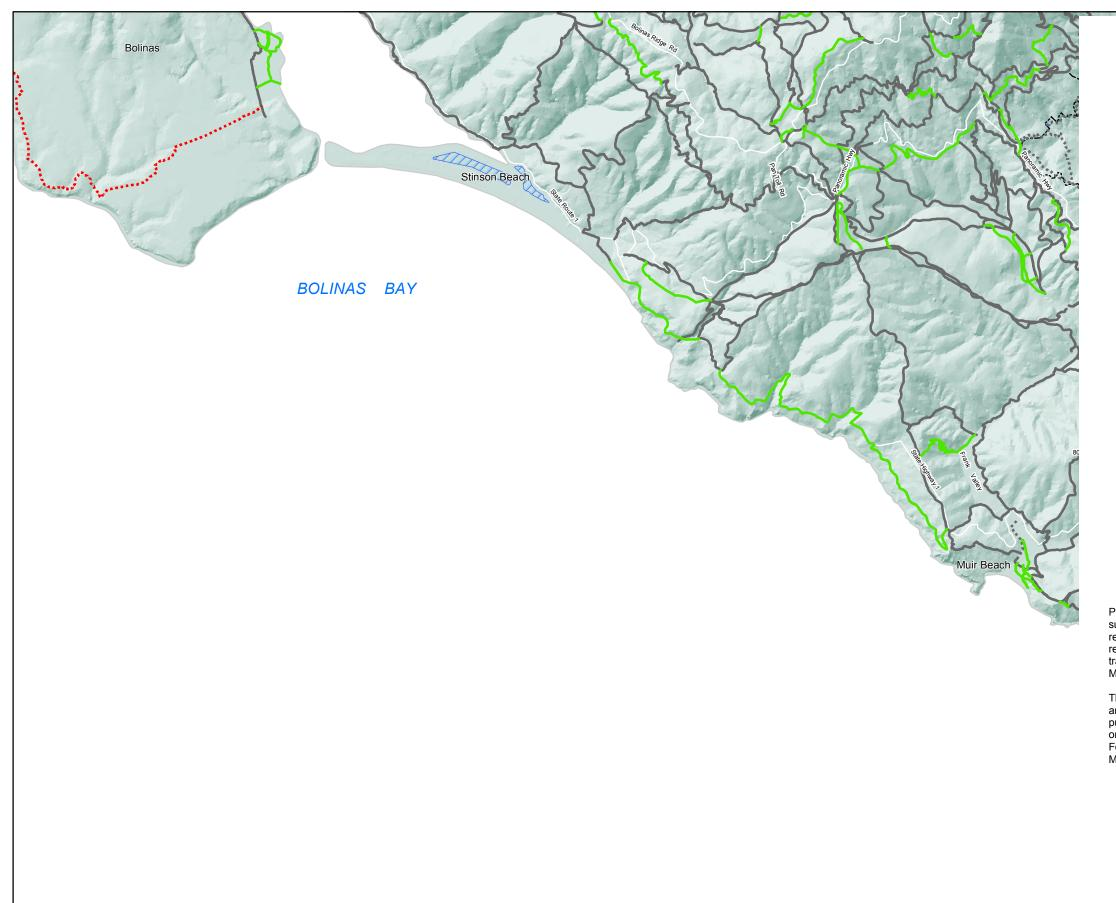
This map is not a trail guide. This map is a planning tool. Many of the routes or staging areas identified on the map are simply proposed and not open to the public for any purpose. This map does not convey any rights to the public to use any trail routes shown on this drawing; nor does this map exempt any person from trespassing charges. For copies of maps about existing trails that are available for public use, contact the Marin County Department of Parks and Open Space at (415) 499-6387.

0 2,000 4,000 8,00

THIS MAP WAS DEVELOPED FOR GENERAL PLAN PURPOSES. THE COUNTY OF MARIN IS NOT RESPONSIBLE OR LIABLE FOR USE OF THIS MAP BEYOND ITS INTENDED PURPOSE.

Date: August 27, 2007

File: Trail 2-19e.mxd



MAP 2-19f MARIN COUNTYWIDE TRAILS PLAN: Status of the 1994 CWP to the Draft CWP Update

Legend

County Boundary

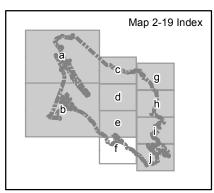
City Boundary

Water Bodies

Trails

Existing 1994 CWP Trails
Proposed 1994 CWP Trails
Trails Constructed Since 1994

Trails Proposed in the Draft CWP Update



IMPORTANT NOTICE

Proposed trail routes indicated shall not be considered specific trail alignments; such alignments shall be obtained and developed pursuant to the trail implementation recommendations set forth in the Marin Countywide Plan. Trail easements may only be requested along routes as are generally shown on this map. For further information on trail alignment and general plan policies, please contact the Marin County Community Development Agency at (415) 499-6269.

This map is not a trail guide. This map is a planning tool. Many of the routes or staging areas identified on the map are simply proposed and not open to the public for any purpose. This map does not convey any rights to the public to use any trail routes shown on this drawing; nor does this map exempt any person from trespassing charges. For copies of maps about existing trails that are available for public use, contact the Marin County Department of Parks and Open Space at (415) 499-6387.

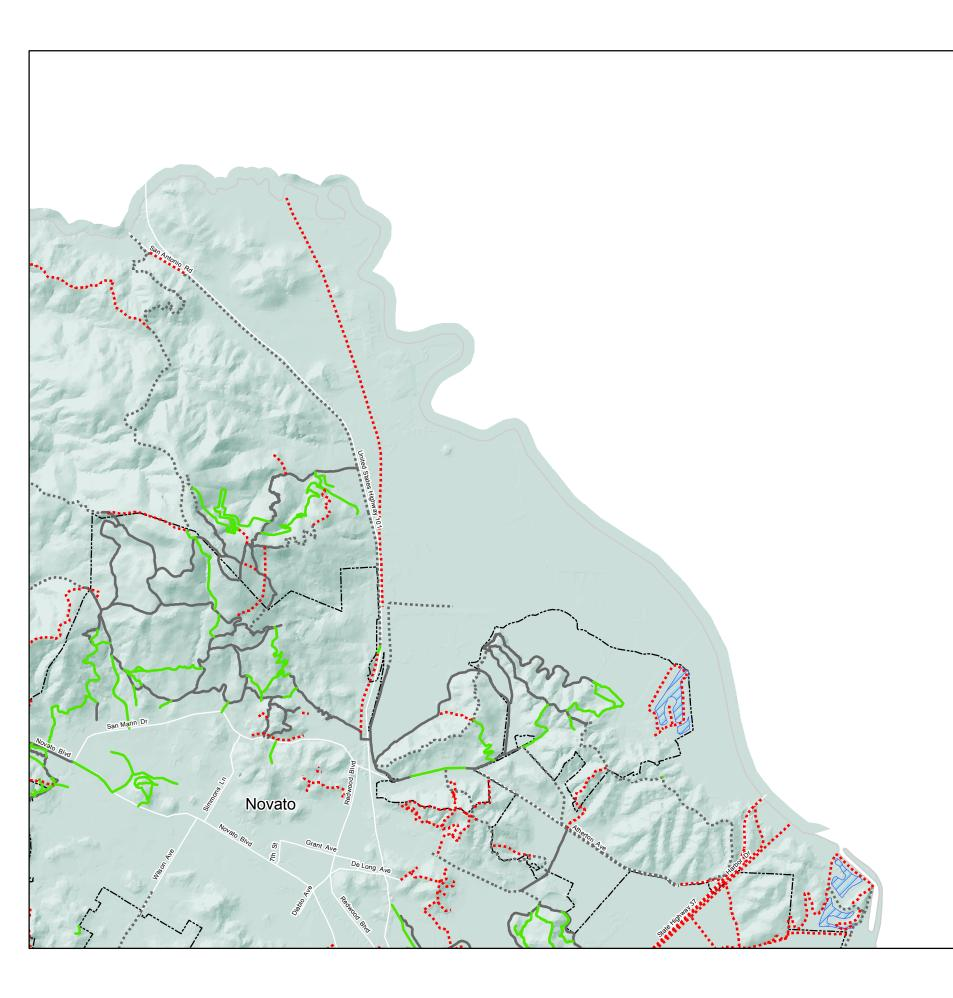
Fe 0 2,000 4,000 8,000

THIS MAP WAS DEVELOPED FOR GENERAL PLAN PURPOSES. THE COUNTY OF MARIN IS NOT RESPONSIBLE OR LIABLE FOR USE OF THIS MAP BEYOND ITS INTENDED PURPOSE.

Date: August 27, 2007

File: Trail 2-19f.mxd





MAP 2-19g MARIN COUNTYWIDE TRAILS PLAN: Status of the 1994 CWP to the Draft CWP Update

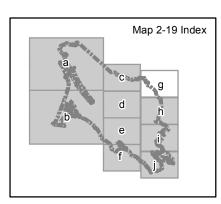
Legend

County Boundary
City Boundary
Water Bodies

Trails

Existing 1994 CWP Trails
Proposed 1994 CWP Trails
Trails Constructed Since 1994

Trails Proposed in the Draft CWP Update



IMPORTANT NOTICE

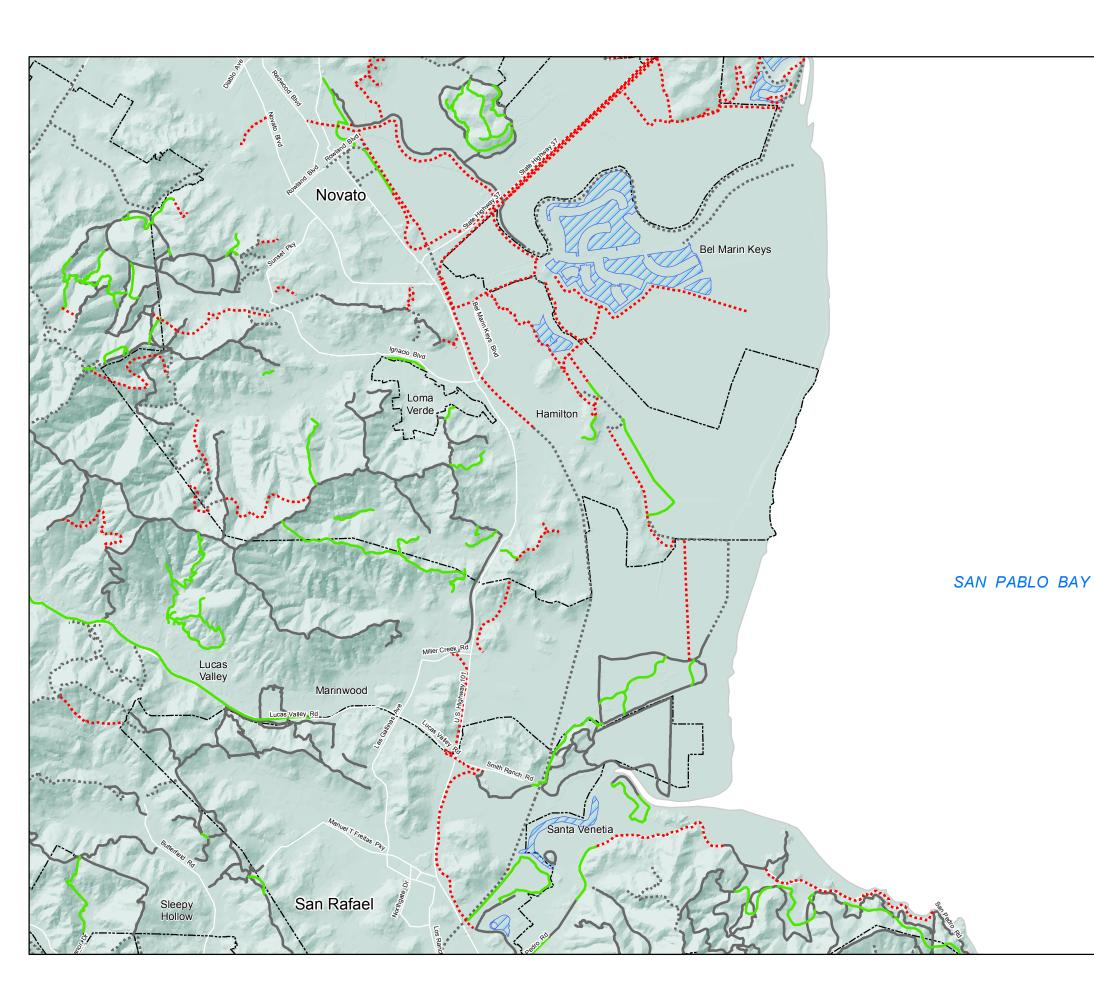
Proposed trail routes indicated shall not be considered specific trail alignments; such alignments shall be obtained and developed pursuant to the trail implementation recommendations set forth in the Marin Countywide Plan. Trail easements may only be requested along routes as are generally shown on this map. For further information on trail alignment and general plan policies, please contact the Marin County Community Development Agency at (415) 499-6269.

This map is not a trail guide. This map is a planning tool. Many of the routes or staging areas identified on the map are simply proposed and not open to the public for any purpose. This map does not convey any rights to the public to use any trail routes shown on this drawing; nor does this map exempt any person from trespassing charges. For copies of maps about existing trails that are available for public use, contact the Marin County Department of Parks and Open Space at (415) 499-6387.

0 2,000 4,000 8,000

THIS MAP WAS DEVELOPED FOR GENERAL PLAN PURPOSES. THE COUNTY OF MARIN IS NOT RESPONSIBLE OR LIABLE FOR USE OF THIS MAP BEYOND ITS INTENDED PURPOSE.

Date: August 27, 2007 File: Trail 2-19g.mxd



MAP 2-19h MARIN COUNTYWIDE TRAILS PLAN: Status of the 1994 CWP to the Draft CWP Update

Legend

County Boundary

____ City Boundary

Water Bodies

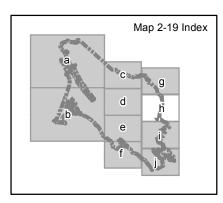
Trails

Existing 1994 CWP Trails

Proposed 1994 CWP Trails

Trails Constructed Since 1994

Trails Proposed in the Draft CWP Update



IMPORTANT NOTICE

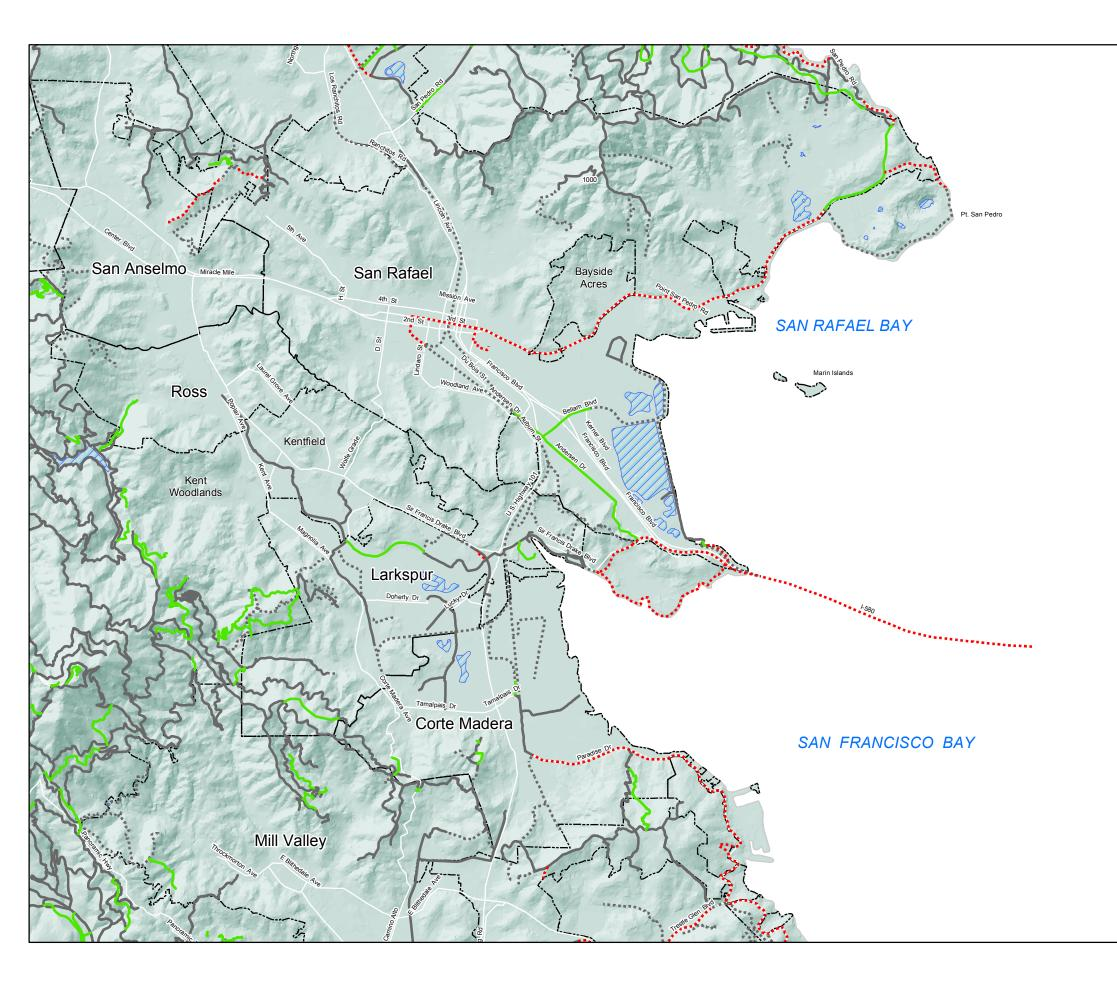
Proposed trail routes indicated shall not be considered specific trail alignments; such alignments shall be obtained and developed pursuant to the trail implementation recommendations set forth in the Marin Countywide Plan. Trail easements may only be requested along routes as are generally shown on this map. For further information on trail alignment and general plan policies, please contact the Marin County Community Development Agency at (415) 499-6269.

This map is not a trail guide. This map is a planning tool. Many of the routes or staging areas identified on the map are simply proposed and not open to the public for any purpose. This map does not convey any rights to the public to use any trail routes shown on this drawing; nor does this map exempt any person from trespassing charges. For copies of maps about existing trails that are available for public use, contact the Marin County Department of Parks and Open Space at (415) 499-6387.

Fe 2,000 4,000 8,000

THIS MAP WAS DEVELOPED FOR GENERAL PLAN PURPOSES. THE COUNTY OF MARIN IS NOT RESPONSIBLE OR LIABLE FOR USE OF THIS MAP BEYOND ITS INTENDED PURPOSE.

Date: August 27, 2007 File: Trail 2-19h.mxd



MAP 2-19i MARIN COUNTYWIDE TRAILS PLAN: Status of the 1994 CWP to the Draft CWP Update

Legend

County Boundary

City Boundary

900 Elevation

Water Bodies

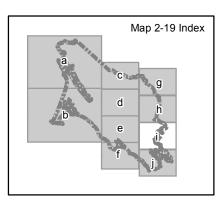
Trails

Existing 1994 CWP Trails

Proposed 1994 CWP Trails

Trails Constructed Since 1994

Trails Proposed in the Draft CWP Update



IMPORTANT NOTICE

Proposed trail routes indicated shall not be considered specific trail alignments; such alignments shall be obtained and developed pursuant to the trail implementation recommendations set forth in the Marin Countywide Plan. Trail easements may only be requested along routes as are generally shown on this map. For further information on trail alignment and general plan policies, please contact the Marin County Community Development Agency at (415) 499-6269.

This map is not a trail guide. This map is a planning tool. Many of the routes or staging areas identified on the map are simply proposed and not open to the public for any purpose. This map does not convey any rights to the public to use any trail routes shown on this drawing; nor does this map exempt any person from trespassing charges. For copies of maps about existing trails that are available for public use, contact the Marin County Department of Parks and Open Space at (415) 499-6387.

Fe 0 2,000 4,000 8,000

THIS MAP WAS DEVELOPED FOR GENERAL PLAN PURPOSES. THE COUNTY OF MARIN IS NOT RESPONSIBLE OR LIABLE FOR USE OF THIS MAP BEYOND ITS INTENDED PURPOSE.

Date: August 27, 2007

File: Trail 2-19i.mxd

